AGENDA SUPPLEMENT (1)

Meeting: Western Area Planning Committee

Place: Council Chamber - County Hall, Bythesea Road, Trowbridge, BA14 8JN

Date: Wednesday 12 April 2023

Time: 3.00 pm

The Agenda for the above meeting was published on <u>31 March 2023</u>. Additional documents are now available and are attached to this Agenda Supplement.

Please direct any enquiries on this Agenda to Ellen Ghey of Democratic Services, County Hall, Bythesea Road, Trowbridge, direct line 01225 718259 or email <u>ellen.ghey@wiltshire.gov.uk</u>

Press enquiries to Communications on direct lines (01225)713114/713115.

This Agenda and all the documents referred to within it are available on the Council's website at <u>www.wiltshire.gov.uk</u>

<u> Part I (Pages 3 - 38)</u>

DATE OF PUBLICATION: 6 April 2023

Presentation Slides

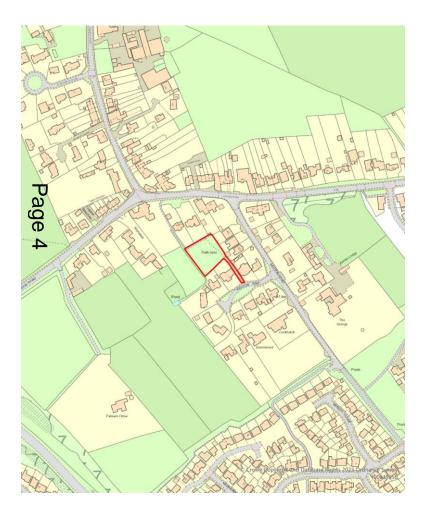
This page is intentionally left blank



Western Area Planning Committee

12 April 2023

7a) PL/2022/05120 - Land off Ashton Rise, Hilperton, Trowbridge - The erection of a five bedroom detached dwelling with attached double garage and associated private gardens with vehicular access off Ashton Rise, including the re-routing of an existing footpath. **Recommendation: Approve with conditions**

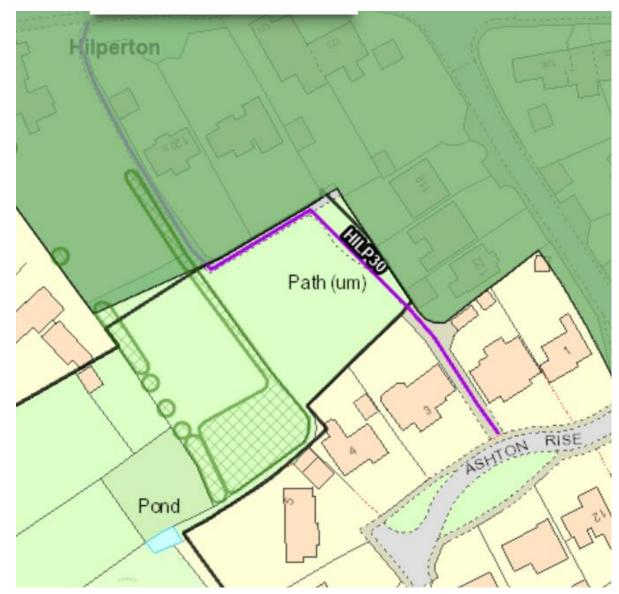




Site Location Plan

Aerial Photography

Site Constraints Summary

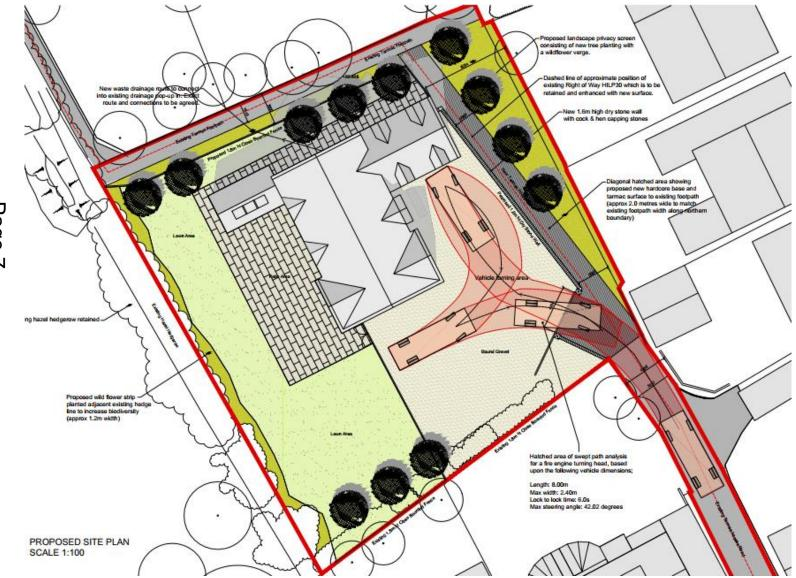


Page 5

PL/2021/03253 - Erection of two detached dwellings, garages and associated works on Land to the south of Lion and Fiddle, Trowbridge Road – Endorsed at WAPC 16/02/2022 – Approved following s106 completion March 2023



Proposed Site Plan



Page 7

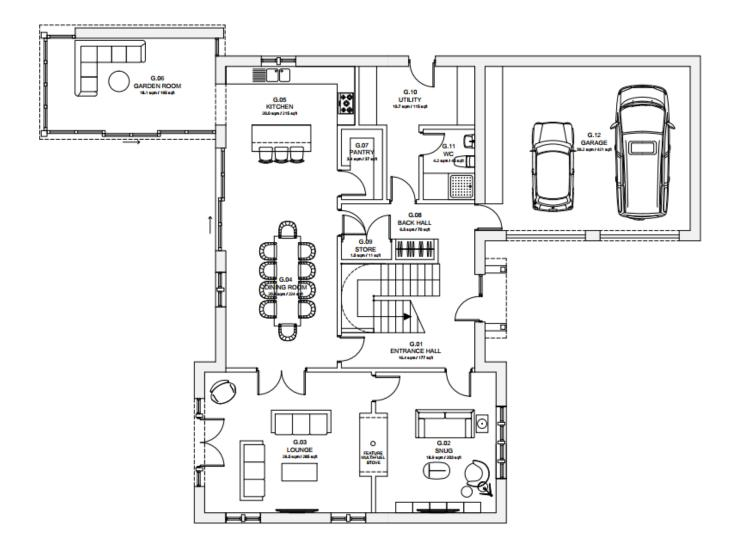


North West Elevation

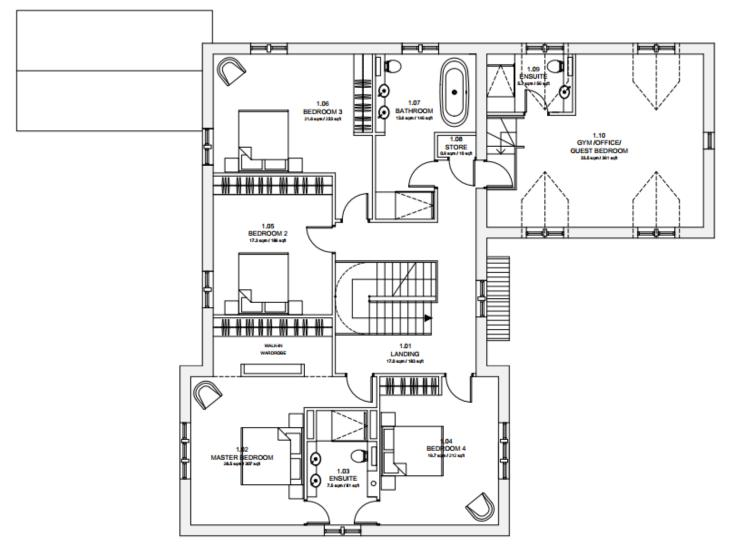


South East Elevation

Proposed Ground Floor Plan



Proposed First Floor Plan



Site Access onto Ashton Rise



Access to Site off Public Footpath/Shared Access Drive





Northeast Boundary of Site (rear of properties fronting Ashton Road) and PROW route adjacent boundary





Page

Northwest Boundary (rear of properties fronting Devizes Road) PROW down right side of view



Southwest Boundary (subject to a Tree Preservation Order)



Southeast Boundary (rear of properties fronting Ashton Rise) with access point

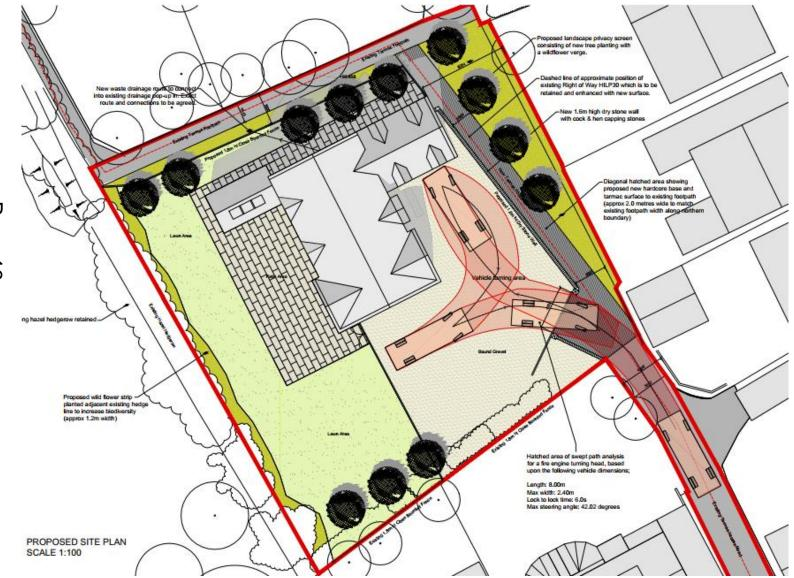


Existing Public Footpath along Northern Boundary of Site



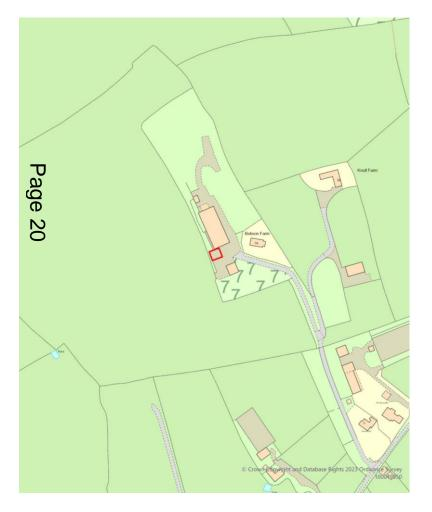



Proposed Site Plan



Page 19

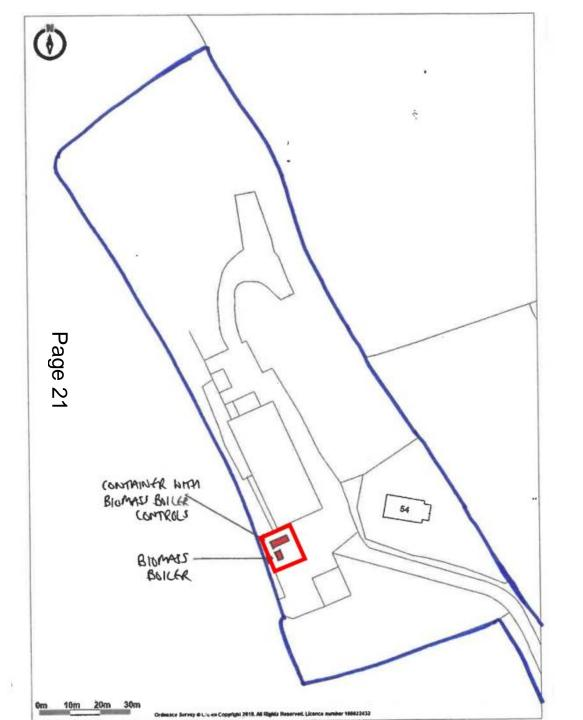
7b) PL/2022/08930 - Bekson Farm, 54 Whaddon Lane, Hilperton, BA14 7RN - Revised submission for the retrospective permanent siting of a Biomass boiler with a 6m high flue and container for the control unit (Resubmission of PL/2021/10373) Recommendation: Approve with conditions





Site Location Plan

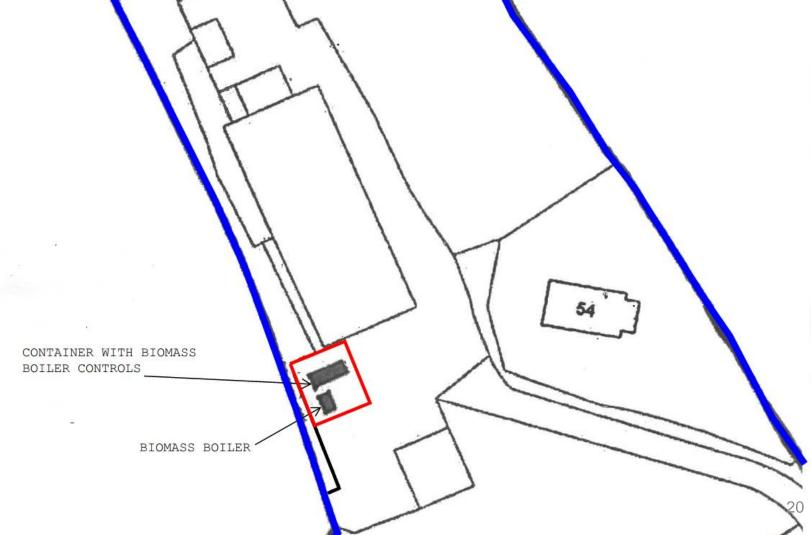
Aerial Photography



Site Location

Block Plan Showing Biomass Boiler







The boiler

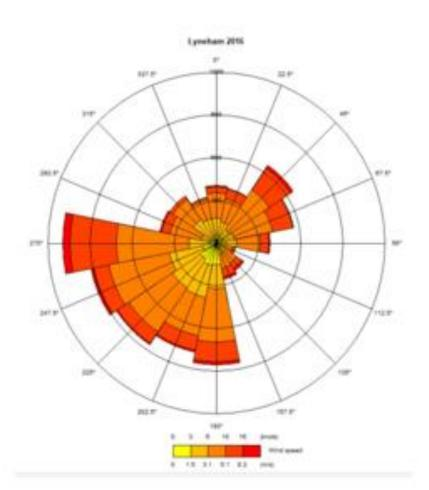




Boiler Control Container

Page 26





Air Quality Report Section A1 Wind Rose Data (Lyneham 2015)



Google Street view image of the access to the application site from Whaddon Lane

26



View from where access road splits to Bekson Farm (left) and Knoll Farm (right)



View from behind Bekson Farm bungalow towards Knoll Farm



The 4m high flue in July 2022

Replacement 6m high flue



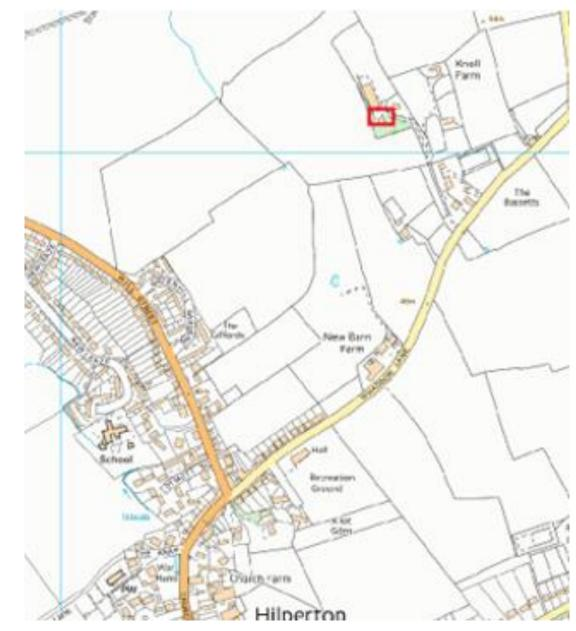


View of drying container (right) and agricultural building (left) with delivery area of pallets



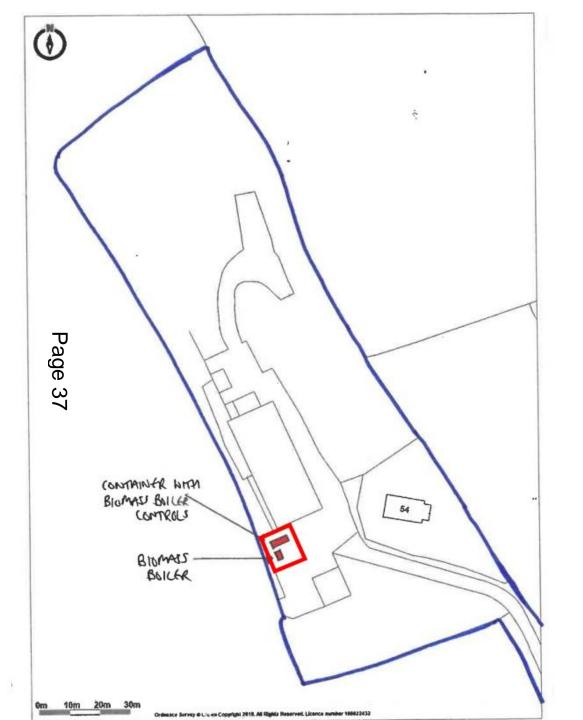
View from inside former piggeries building showing storage of woodchip waiting to be dried and pallet storage

Site Surroundings





View from Greenhill Gardens Hilperton



Site Location



Western Area Planning Committee

12 April 2023